



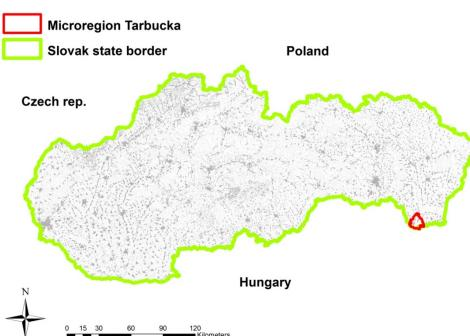


# Public tourism and Recreation vs. Protected areas on the Case Study of Micro-region Tarbucka

L'uboš Molitoris, Katarína Pavličková Department of Landscape Ecology, Faculty of Natural Sciences Comenius University in Bratislava Mlynská dolina B-2, 842 15 Bratislava Tel. 00-421-2-60296589

e-mail: molitoris@fns.uniba.sk, pavlickova@fns.uniba.sk

#### Research area localization and layout:



9 villages and their cadastres:
Zemplin, Ladmovce, Somotor, Vinicky,
Klin o./Bodrog, Streda o./Bodrog,
Maly Kamenec, Velky Kamenec,
Strazne

Eastern Slovak lowland, **District of Trebisov** Ladmovce Viničky Strážne Streda nad Bodrogom Veľký Kamenec Malý Kamenec

South of the

#### The evalution of recreational landscape potential:

Methodology based on authors Andel, Balej, Suchevic (2008)

#### Set the 4 indicators

- 1. natural potential (including protected areas)
- 2. culture-historical potential
- 3. recreational infrastructure
- 4. environmental infrastructure



#### Recreational activities

hiking, cycle tourism, rural tourism, hunting, water recreation and fish hunting, non specified tourism (flying, paragliding, horseback riding, alternative sports e.g.)







# The evalution of recreational landscape potential Forest area cathegory example

#### Indicator cathegory

Forest areas (F) – categories F1 to F4 have been calculated and measured in GIS as a percentage measurement of forest area in cadastre to total measurement of the cadastre, F1 (0-5 %), F2 (5-30 %), F3 (30-60) %, F4 (> 60 %)

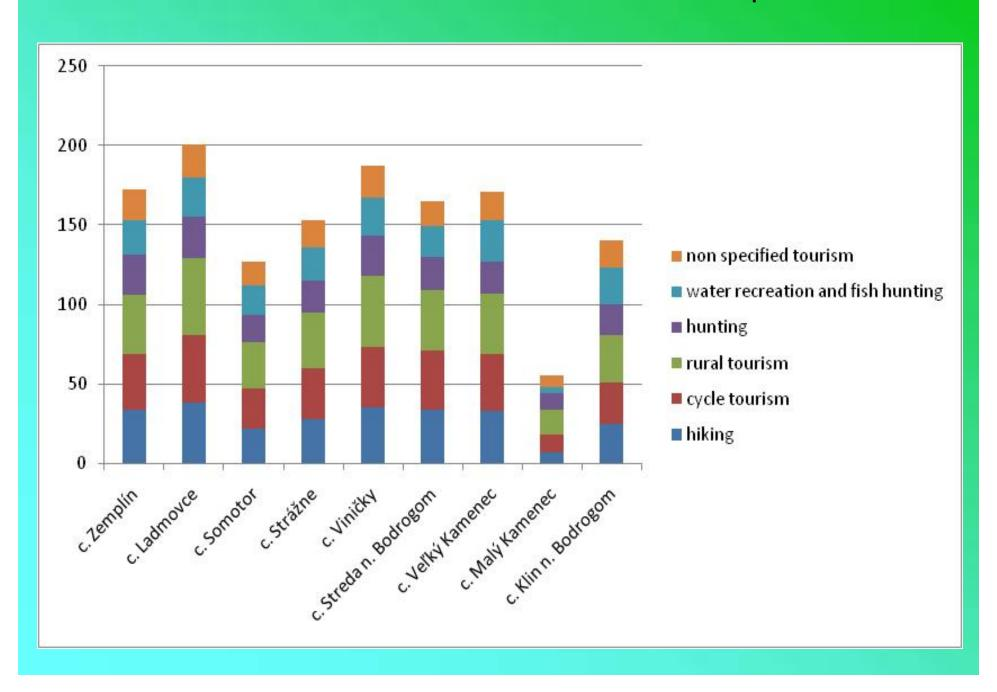
#### Indicator importance

	types and their importance for each category								
A. Natural and culture- historical potential	hiking	· .	rural tourism	hunting	Water	non			
					recreationand	specified			
					fish hunting	tourism			
A1 Forest areas	4	3	3	4	1	2			

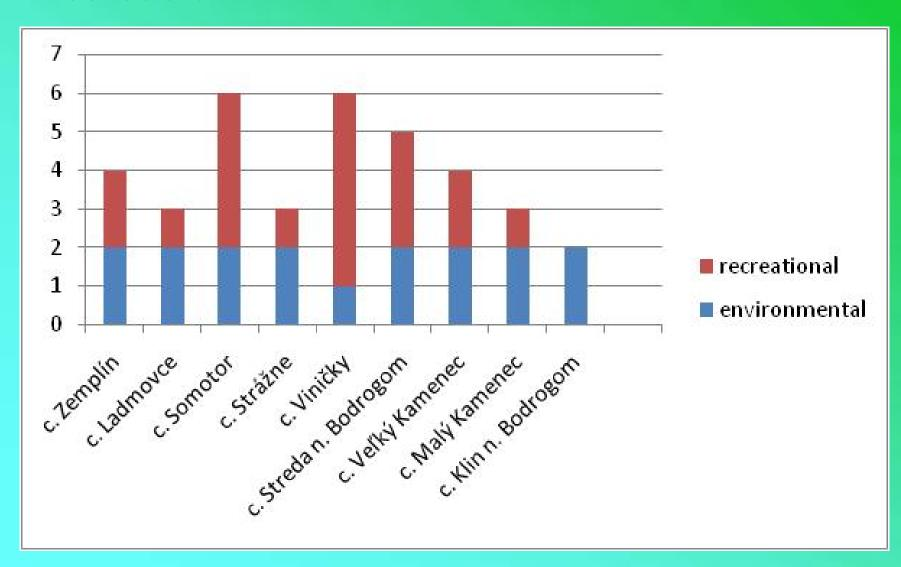
#### The Evaluation of natural potential

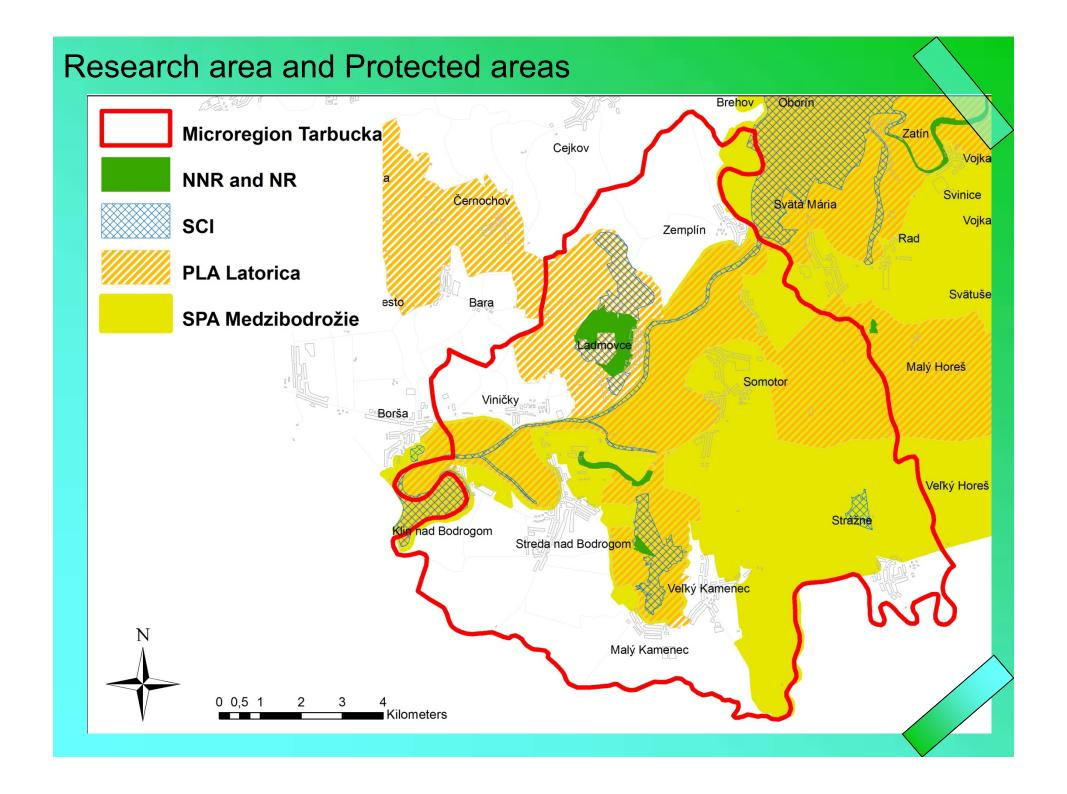
	types (number of points is representing category x importance)									
	category 1-4	hiking	cycle tourism	rural tourism	hunting	Water recreation and fish hunting	non specified tourism			
cadastre Zemplin										
A1 Forest areas	3	12	9	9	12	3	6			

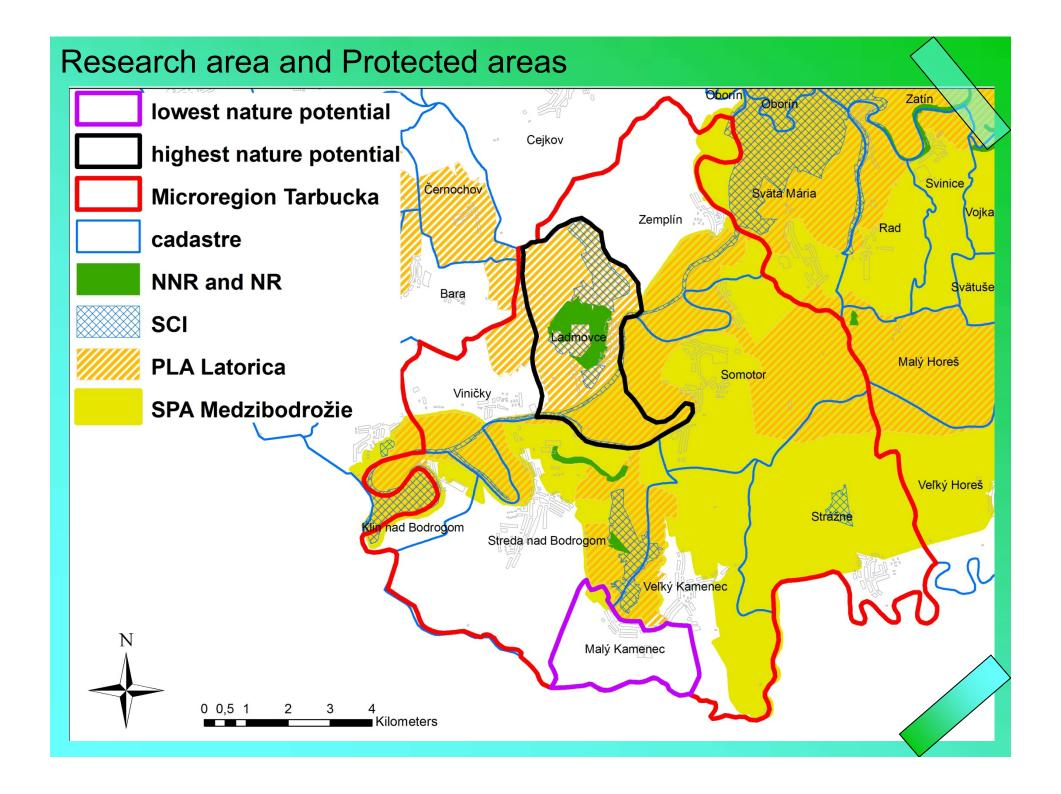
#### The Evaluation of the natural and culture-historical potential



## The evalution of the recreational and environmental infrastructure







### The Micro-region Tarbucka in picture mosaic













## Thanks for the attention

Department of Landscape Ecology Faculty of Natural Sciences Comenius University in Bratislava







